ELF and the use of standards ISO/TC 211 and OGC standards

Olaf Magnus Østensen

Chair of ISO/TC 211 Co-ordinator ELF-project







International Organization for TC 211 Standardization







Two ISO/OGC/IHO initiatives: Collaboration of SDOs and Study Group on SDG

• UN-GGIM session 5, August 2015 in New York, from the Report (5/108):

(e) Noted the need for the <u>further development of harmonized and interoperable</u> <u>standards between the statistical and geospatial communities</u>, expressed its appreciation to the standards organizations for their increased efforts in this area, and encouraged Member States to contribute to these efforts, in particular through collaboration with the Expert Group on the Integration of Statistical and Geospatial Information;

(f) Urged Member States to participate in <u>the proposed joint study group</u> and in the international geospatial standards development processes of the Open Geospatial Consortium, the Technical Committee 211 of the International Organization for Standardization and the International Hydrographic Organization and other relevant standards bodies, in order to ensure that the geospatial standards required to monitor and measure the sustainable development goals are relevant and available.





Content

- Status of initiatives
 - Collaboration on standards
 - Study of SDGs and targets
- Overview of ELF
 - ELF concept
 - Data content
 - Services
 - Licensing
- Integrating statistics
 - Table Joining Service
 - CASPeR client
- Future of ELF
 - Organizational setup







Relevant standards bodies

- ISO/TC 69 Applications of statistical methods
 - Sampling, testing, accuracy 102 standards
- ISO/TC 154 Processes, data elements and documents in commerce, industry and administration
 - ISO 17369:2013 Statistical data and metadata exchange (SDMX) (also Sdmx)
 - else, standards for commerce, EDIFACT, ebXML, ...
- in geospatial, ISO/TC 211, OGC, IHO
- in IT, W3C, OASIS, IETF, ...
- •

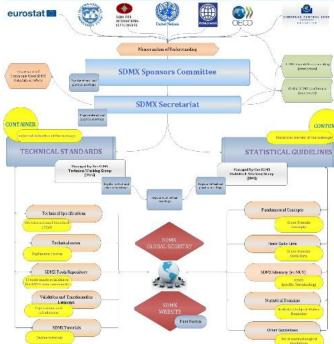




The existing core standards extract ...

- SDMX
- ISO 19103, 19109, 19115, ...
- O&M (ISO 19156), ISO 19112
- GML (ISO 19136)
- WMS (ISO 19128)
- WFS (ISO 19142)
- WCS
- TJS
- ISO 19152 LADM
- ISO 19160 series on addressing













- INSPIRE metadata datasets and services
- ISO 19115-1:2014 Geographic information Metadata Part 1: Fundamentals
- ISO 19115-2:2008 Geographic information Metadata Part
 2: Extensions for imagery and gridded data (under revision)
- ISO 19115-3 Geographic information Metadata Part 3: XML schema implementation of metadata fundamentals
- DCAT AP for describing public sector datasets in Europe
- DCAT interoperability between data catalogs





Draft JSG report - ISO/OGC







Not more than a template yet ...

IAEG-SDGs

Inter-agency Expert Group on SDG Indicators

Metadata compilation

1 Poverty

Goal 1 End poverty in all its forms everywhere

Targets	Indicator	Analysis
1.1 By 2030, eradicate extreme poverty for all people everywhere, currently measured as people living on less than \$1.25 a day	Indicator 1.1.1: Proportion of population below the international poverty line, by sex, age, employment status and geographical location (urban/rural)	S
1.2 By 2030, reduce at least by half the proportion of men, women and children of all ages living in poverty in all its dimensions according to national definitions	Indicator 1.2.1: Proportion of population living below the national poverty line, by sex and age Indicator 1.2.2: Proportion of men, women and children of all ages living in poverty in all its dimensions according to national definitions	S
1.3 Implement nationally appropriate social protection systems and measures for all, including floors, and by 2030 achieve substantial coverage of the poor and the vulnerable	Indicator 1.3.1: Proportion of population covered by social protection floors/systems, by sex, distinguishing children, unemployed persons, older persons, persons with disabilities, pregnant women, newborns, work- injury victims and the poor and the vulnerable	S

Metadata for Goal 1
 Metadata for Goal 2

B Metadata for Goal 3

Metadata for Goal 4

Metadata for Goal 5

🖹 Metadata for Goal 6

Metadata for Goal 7

Metadata for Goal 8

Metadata for Goal 9

Metadata for Goal 10

Metadata for Goal 11

Metadata for Goal 12

Metadata for Goal 13

🖹 Metadata for Goal 14

🖹 Metadata for Goal 15

Metadata for Goal 16

🖹 Metadata for Goal 17





What is ELF? ... in short:

The European Location Framework is a technical infrastructure which delivers

authoritative, interoperable, cross-border

geospatial reference data for analysing and understanding information connected to places and features









ELF cloud platform

A single access point to pan-European services

Montlucon







It is all about the Content!

Data content providers in 2016/17

Project partner countries 20)

Data provider outside project (4)

Contributors to ELF Global/Regional through EuroGeographics products ERM,EGM,EBM






ELF data content and specifications

Supported versions

- INSPIRE v3
- ELF v1/INSPIRE v4









Details on versions

- INSPIRE version 3
- ELF version 1.0

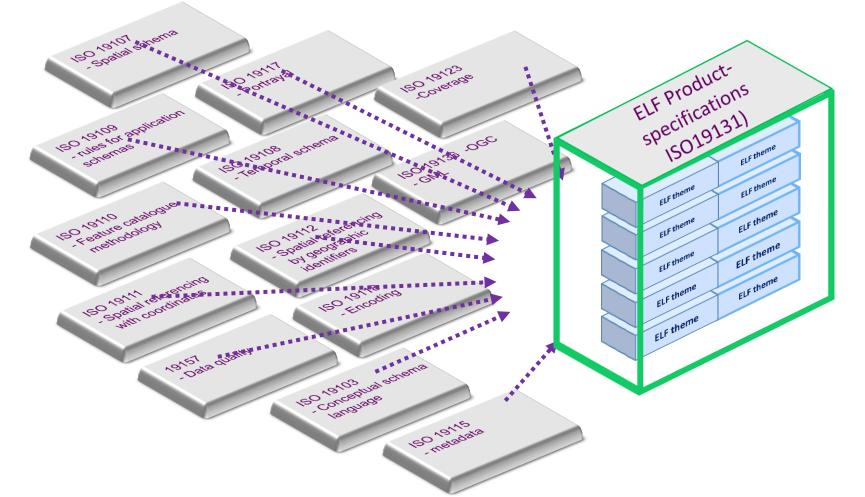


- Based upon INSPIRE version 4 (where version 4 exists)
- Extensions for the following themes
 - AU Administrative units
 - TN Transport networks (common elements, air, railway, road, water)
 - GN Geographical names
 - HY Hydrography (network, physical waters)
- mostly caused by legacy requirements, e.g. EuroGeographics products EBM, ERM, and additional requirements, e.g. from Eurostat





State-of-the-art modelling using International Standards and ELF modelling guidelines



Precise data specifications – a necessity for evidence-based decisions





ELF builds on INSPIRE ...

- Cadastral Parcels
- Addresses
 Addresses
- Administrative Units
- Hydrography
- Sea regions
- Transport Networks
- Geographical Names
- Elevation
- Land Cover
- Buildings
- Protected Sites

- CP
- AD
- AU
- HY phys & network
- SR
- TN road, rail, air, cable
- GN
- EL grid & vector
- LC
- BU 2D & 2D extended
- PS










ELF service types



ELF is all about accessing data as services





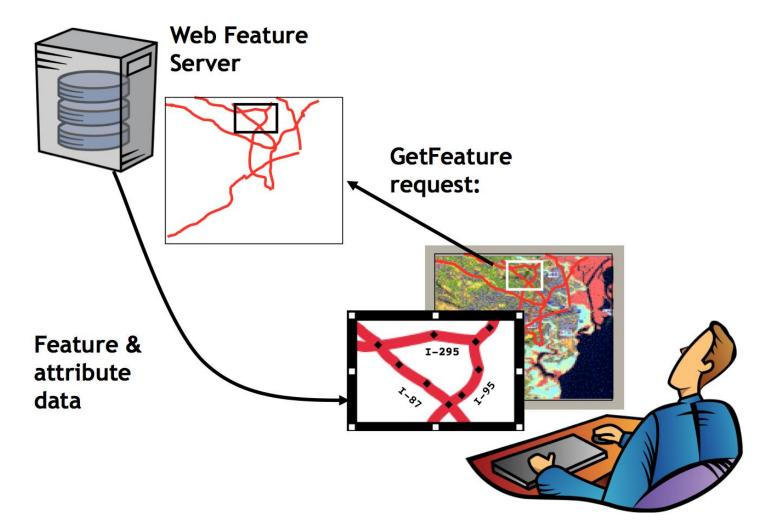
ELF highlights

- The ELF basemap administrative and topographic
- The cadastral index map including parcels, addresses and buildings
- The ELF download services
- The cascaded download services
- The Geolocator
- The Geo Product Finder
- The geotools





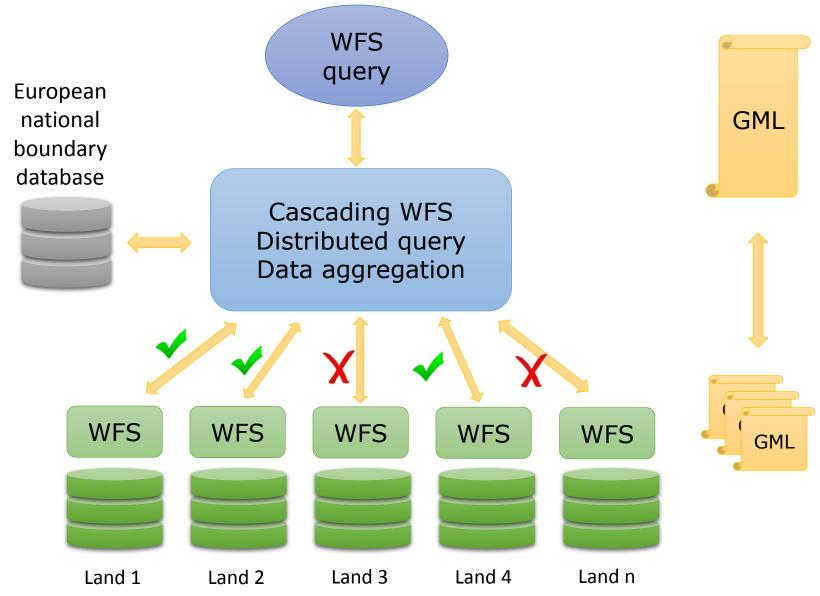
Download services – the key ELF service type







Innovation – Operational cascading WFS







Some other key ELF Products

- ELF Topographic Basemap
 - WMTS
- ELF Administrative Basemap
 - WMS using EuroBoundaryMap
- ELF Cadastral Index Map
 - Cascading WMS using CP, BU, AD and AU
- ELF Geo Locator
 - Geo-referencing API using GN, AD and AU







Implementation plan -> October 2016

Country	BE	NL	GB	IE	FR	ES	PT	NO	FI	SE	DK	IS	LT	LV	DE	PL	CZ	SI	RS	HU
ELF Basemap																				
Cadastral Index Map																				
	Download services																			
Download AU																				
Download GN																				
Download_HY-PW																				
Download_HY-NW																				
Download_LC																				
Download_TN-Air																				
Download_TN-Road																				
Download_TN-Rail																				
Download_TN-Cable																				
Download_TN-Water																				
Download_EL																				
Download_EL Grid																				
Download_BU_2D																				
Download_BU_Ex																				
Download_AD																				
Download_CP																				
Download_PS																				
Download_SR																				
Download_SU																				





ELF Geotools

★ Transformation

- \star Data Quality Validation
- \star Generalisation
- Edge Matching
- \star Visualisation
- Change Detection
- ★ Table Joining Service
 - Security Manager



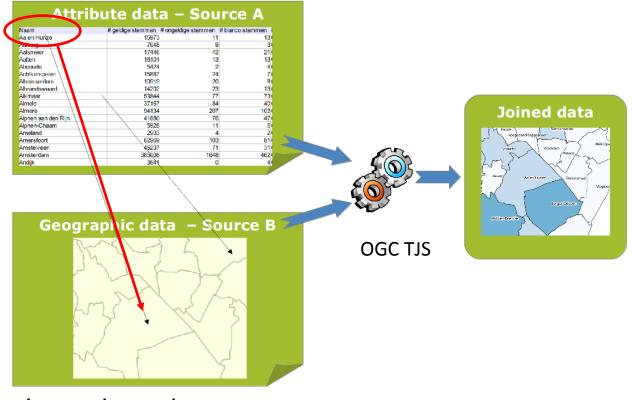




Table joining (service) and unique id's (keys)

tabular data

Unique id's (keys)

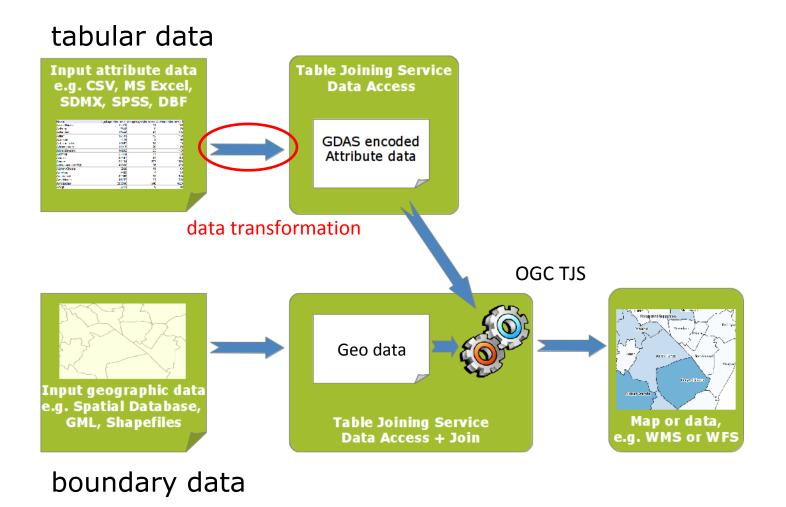


boundary data





TJS and the GDAS (XML) data format

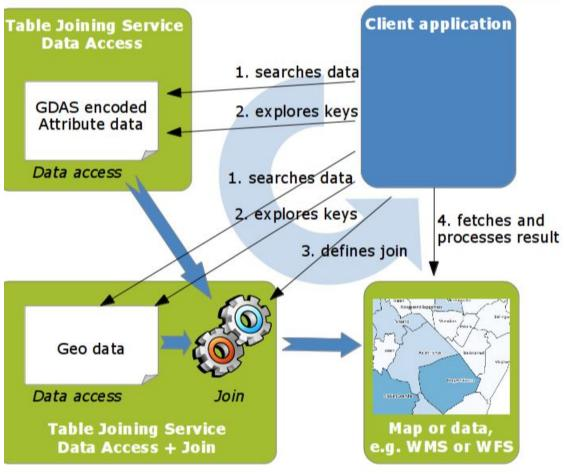






Client application and TJS operations

tabular data

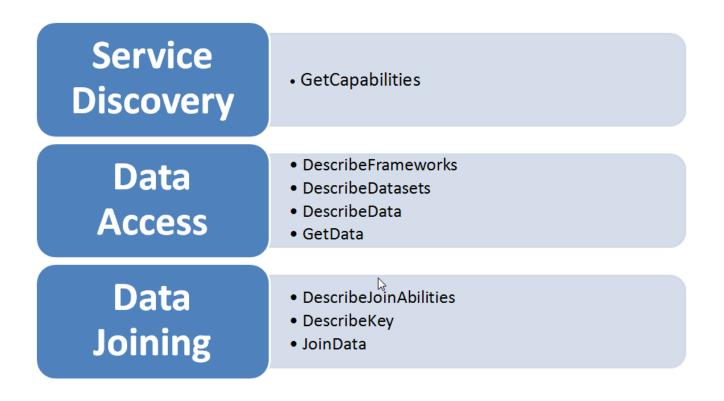


boundary data





OGC TJS operations







One Reference Geo-Information Source for Europe

APPLICATIONS MENU

(Overview
	Health Statistics
F	Real Estate
1	Insurance
F	Emergency Mapping
SI	EARCH
	Search

Health Statistics



As an example of the ELF in action, this part of the project, led by the Geodetic Institute of Slovenia and Kadaster of Netherlands will develop an application for visualising geo-statistics and providing the basis of a geo-statistical reference framework, dealing specifically with the INSPIRE theme of Human Health and Safety.

Human health analysis starts with information on the geographical distribution of such areas as allergies, cancers, and respiratory diseases. For this purpose, health data from environmental, health or statistical agencies will be linked to administrative and/or statistical units using the ELF platform as the authoritative reference of geo-information.

UPCOMING EVENTS

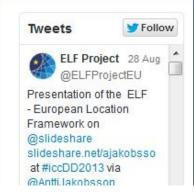
European Forum for Geostatistics

Sofia, Bulgaria Wednesday, October 23, 2013 to Friday, October 25, 2013 Esri EMEA User

Conference

Munich, Germany Wednesday, October 23, 2013 to Friday, October 25, 2013

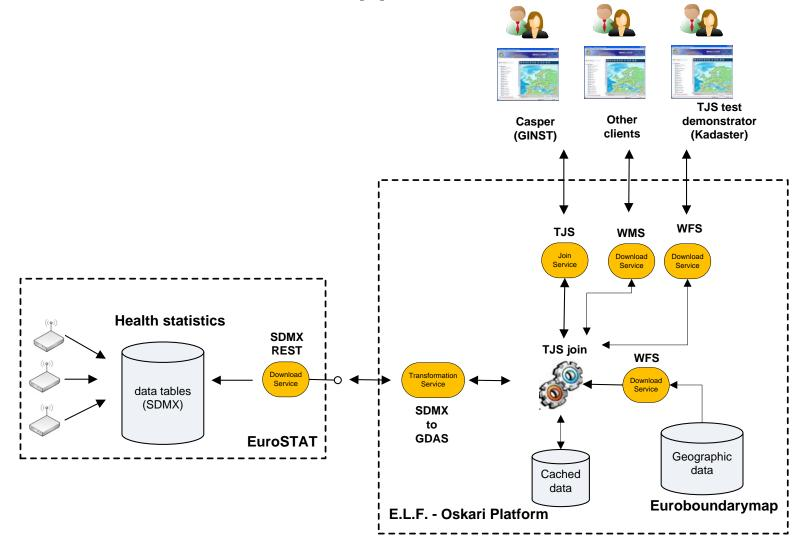
TWITTER







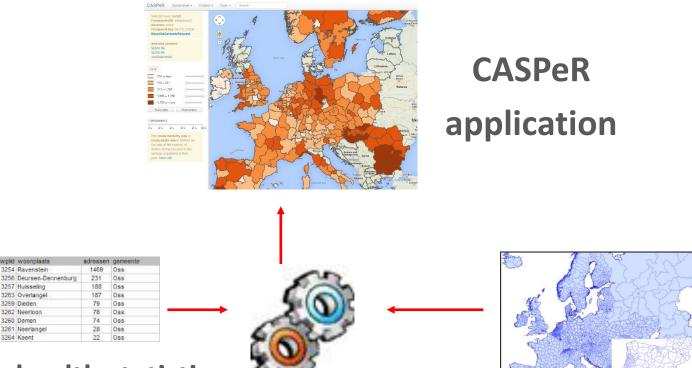
Architecture deployment E.L.F. health statistics application







Mapping European health statistics



TJS

Eurostat's health statistics

wolid woonplaats

3254 Ravenstein

3257 Huisseling

3263 Overlangel

3259 Dieden

3260 Demen

3264 Keen

3262 Neerloon

3261 Neerlance

5371

5371

5371

5371

5371

5371

(>300 tables)

ELF platform Administrative Units





Eurostat's health statistics (>300 tables)

		Register Links Contact Important legal notice English (en)
European Commission		E <a>Regional health statistics (reg_hlth)
eurostat Your	key to European statistics	Causes of death (reg_hlth_cdeath) 🕮
		Causes of death by NUTS 2 regions - crude death rate per 100 000 inhabitants - annual data (http://diaconstructure.com/
European Commission > Eurostat > \$	Statistics > Browse / Search datal	Causes of death by NUTS 2 regions - absolute Number, 3 years average - total (hlth_cd_ynrt)
	Home Statistics	Causes of death by NUTS 2 regions - absolute Number, 3 years average - males (hlth_cd_ynrm) (1)
		Causes of death by NUTS 2 regions - absolute Number, 3 years average - females
Statistics	Browse / Search Databa	Causes of death by NUTS 2 regions - crude death rate per 100 000 inhabitants, 3 years average
Statistics by theme	To use enhanced function	Causes of death by NUTS 2 regions - crude death rate per 100 000 inhabitants, 3 years average - males (hlth_cd_ycdrm)
Statistics A - Z		Causes of death by NUTS 2 regions - crude death rate per 100 000 inhabitants, 3 years average - females (hlth_cd_ycdrf)
Browse / Search database	Search in tree:	Causes of death by NUTS 2 regions - standardised death rate per 100 000 (Important note)
Bulk download	Navigation tree:	□ □ Health care: resources and patients (non-expenditure data) (reg_hlth_care)
SDMX Web Services		Health personnel by NUTS 2 regions (hlth_rs_prsrg)
Access to microdata	Your search has matched	Hospital beds by NUTS 2 regions (http://spisg)
GISCO:Geographical Information and maps	Here 🗘 🕒 🖻 Data Naviga	Hospital discharges by diagnosis and NUTS 2 regions, in-patients, total number - total (hlth_co_disch1t)
Metadata	Here 🗘 🗦 🖨 Database I	Hospital discharges by diagnosis and NUTS 2 regions, in-patients, total number - males (http://www.number.com/number.co
Concepts and definitions	🕂 🖻 General	Hospital discharges by diagnosis, NUTS 2 regions, in-patients and total number - females
Legislation and methodology	Euro:	(hlth_co_disch1f) Hospital discharges by diagnosis and NUTS 2 regions, in-patients, per 100 000 inhabitants - total
Classifications	Elaio,	 (hlth_co_disch2t) Hospital discharges by diagnosis and NUTS 2 regions, in-patients, per 100 000 inhabitants - males (1)
Glossaries and thesauri		(hlth_co_disch2m)
National methodologies		Hospital discharges by diagnosis and NUTS 2 regions, in-patients, per 100 000 inhabitants - females (hlth_co_disch2f)
Euro-SDMX Metadata Structure	E Re	Hospital discharges by diagnosis and NUTS 2 regions, day cases, total number - total (http://www.cases.com/discharges/linear-total)
Standard code lists	E Re	Hospital discharges by diagnosist and NUTS 2 regions, day cases, total number - males
Statistical Data and Metadata eXchange (SDMX)	🕀 🧰 Re	(hith_co_disch3m) By diagnosis and NUTS 2 regions, day cases, total number - females
Data validation	E Re	(http://discharts/
	E 🗐 Re	(hlth co disch4t)
	🖻 🔂 Re	Hospital discharges by diagnosis and NUTS 2 regions, day cases, per 100 000 inhabitants - males (http://www.cases.com/action/
	₽	Hospital discharges by diagnosis and NUTS 2 regions, day cases, per 100 000 inhabitants - females (hlth_co_disch4f)
		In-patient average length of stay (days) by NUTS 2 regions - total (hlth_co_inpstt) (1)
		In-patient average length of stay (days) by NUTS 2 regions - males (hlth_co_inpstm)
		In patient average length of stay (days) by NUTE 2 regions _ females (blth_ co_ input)





TJS tabular data transformation tool

GDAS Transformation tool

Input standards:

SDMX



SDMX is an initiative to foster standards for the exchange of statistical information.

Sponsored by BIS - ECB - EUROSTAT - IMF - OECD - UN - World Bank

Odata - Open Data Protocol

CSV









TJS implementation

TJS as a GEOSERVER community plugin Open source project

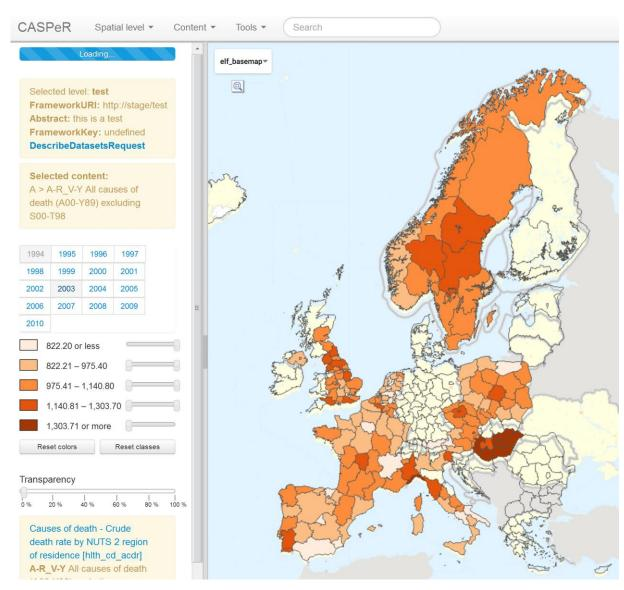
Code public available on GitHub: <u>https://github.com/thijsbrentjens/geoserver/tree/tjs_2.2.x/</u>





CASPeR client

• <u>Demo</u>

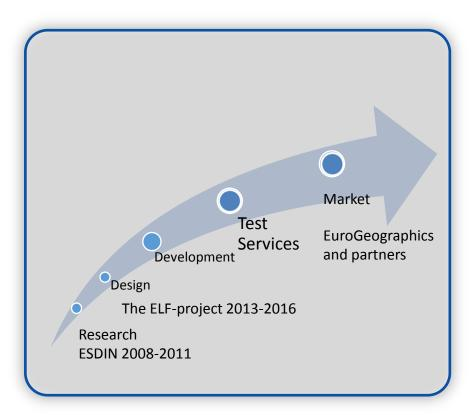






The Future of ELF

... from ELF project the European Location Services – ELS

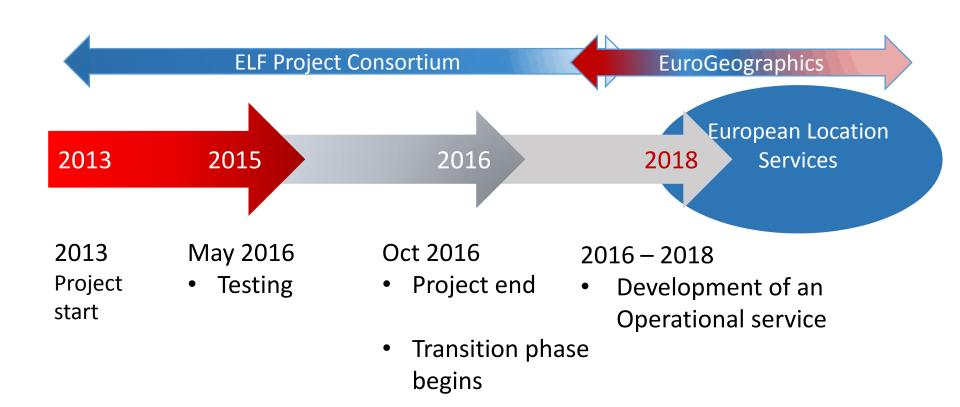








Timescales



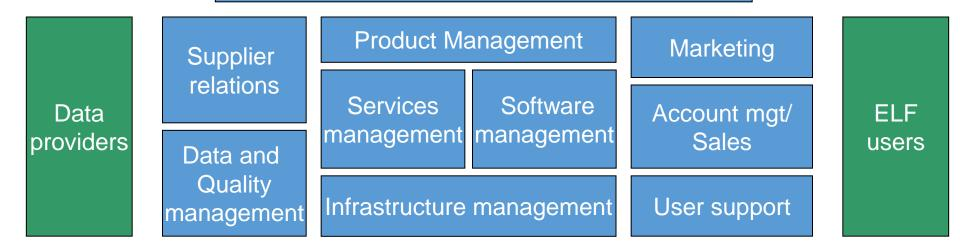




Activity Components

Governance

Support processes







Governance Structure

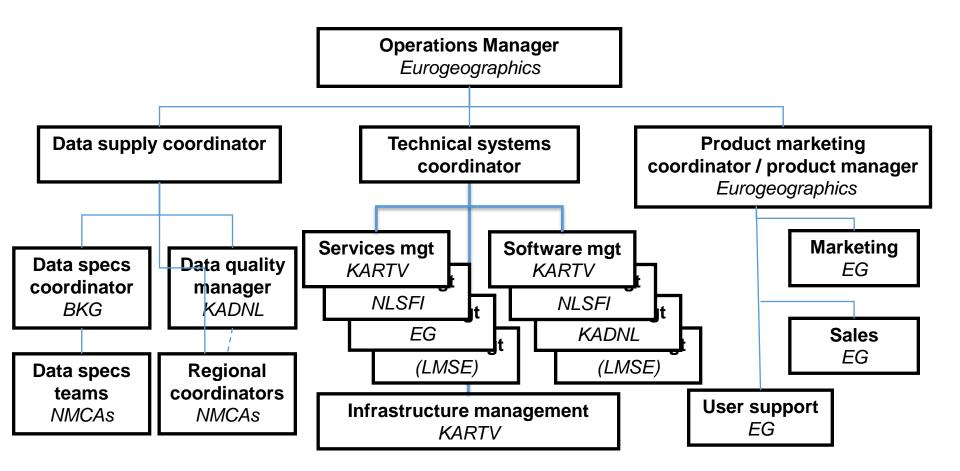
Partnership Forum	ELS manager Chair: Euroge	User Group			
ELS Data and service supply group <i>Chair:</i>	ELS Technical systems group Chair:	ELS Product marketing and supply group Chair:	Development projects EG		

Note: the Governance structure serves to advise Eurogeographics on the strategic aspects of ELF, involving the relevant partners. This is NOT and Operational management structure. Development projects are not in the operational structure but are managed from the management board.





A Federated Management Structure







Thenk you for your attention!

